Weybridge Business Park

DRAWING TITLE General Arrangement Plan Hardworks Proposals

DWG. NO 8404_101

Site Boundary Updated For Planning P1 For Planning REV. DESCRIPTION

> ISSUED BY Peterborough DATE April 2022 SCALE@A1 1:500 STATUS Planning

DRAWN CHECKED APPROVED DPu

T: 01733 310 471 MSo DPu

DPu 22.06.22 DPu 28.04.22 DPu 12.04.22 APP. DATE



S1 - Concrete loading forecourt

S2 - Existing asphalt footway around site boundary

S3 - Concrete flag paving around building and to seating area

parking bays

This drawing may contain: Ordnance Survey material by permission of Ordnance Survey on behalf of the Controller of Her Majesty's Stationery Office © Crown Copyright 2019. All rights reserved.

Reference number 0100031673.

© LDA Design Consulting Ltd. Quality Assured to BS EN ISO 9001 : 2015

No dimensions are to be scaled from this drawing. All dimensions are to be checked on site.

Area measurements for indicative purposes only.

Sources Ordnance Survey

OS Open data / © Natural England / © DEFRA / © DECC / © English Heritage.

Aerial Photography - ESRI, DigitalGlobe, GEOEye, i-cubed, USDA FSA,USGD, AEX,

Getmapping, Aerogrid, IGN,IGP,swisstopo, the GIS User Community

S4 - Non-permeable asphalt to

S5 - Permeable block paving within the parking circulation areas

S6 - Bound gravel surfaced enhanced permissive path to River Wey

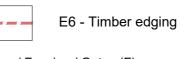
S7 - Concrete blister tactile paving

E1 - Trief concrete kerb

E2 - Concrete drop kerb E3 - Concrete pin kerb edging

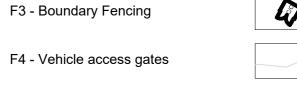
E4 - Raised concrete kerb (125mm)

E5 - Raised concrete kerb (25mm) to parking bays

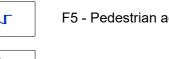


F2 - Bollard

Furniture / Fencing / Gates (F) F1 - Picnic table and bench



F5 - Pedestrian access gates



Existing Contours

F7 - Bin Storage

