WEYBRIDGE BUSINESS PARK

DRAWING TITLE

Illustrated Landscape Masterplan

DWG. NO.

8404_110

P3 For Planning
P2 For Planning
P1 For Planning

T: 01733 310471 ISSUED BY Peterborough DRAWN VW/MSo June 2022 SCALE@A1 1:500 CHECKED DPu APPROVED DPu

DPu 30.06.22 DPu 28.04.22 DPu 12.04.22 APP. DATE

OS Open data / © Natural England / © DEFRA / © DECC / © English Heritage. Contains Ordnance Survey data © Crown copyright and database right 2018 | Aerial Photography - World Imagery: Source: Esri, DigitalGlobe, GeoEye, Earthstar Geographics, CNES/Airbus DS, USDA, USGS, AeroGRID, IGN, and the GIS User Community REV. DESCRIPTION No dimensions are to be scaled from this drawing. All dimensions are to be checked on site. DATE Area measurements for indicative purposes only. STATUS Draft © LDA Design Consulting Ltd. Quality Assured to BS EN ISO 9001 : 2008 Sources: Ordnance Survey

This drawing may contain: Ordnance Survey material by permission of Ordnance Survey on behalf of the Controller of Her Majesty's Stationery Office © Crown Copyright 2018. All rights reserved. Reference number 0100031673








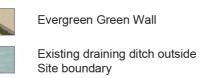


Medium tree



Species Rich Grassland






Existing woodland outside Site boundary

Threshold Planting





Existing woodland

