DRAWING TITLE

General Arrangement Plan

Hardworks Proposals

P2 For Planning P1 For Planning REV. DESCRIPTION

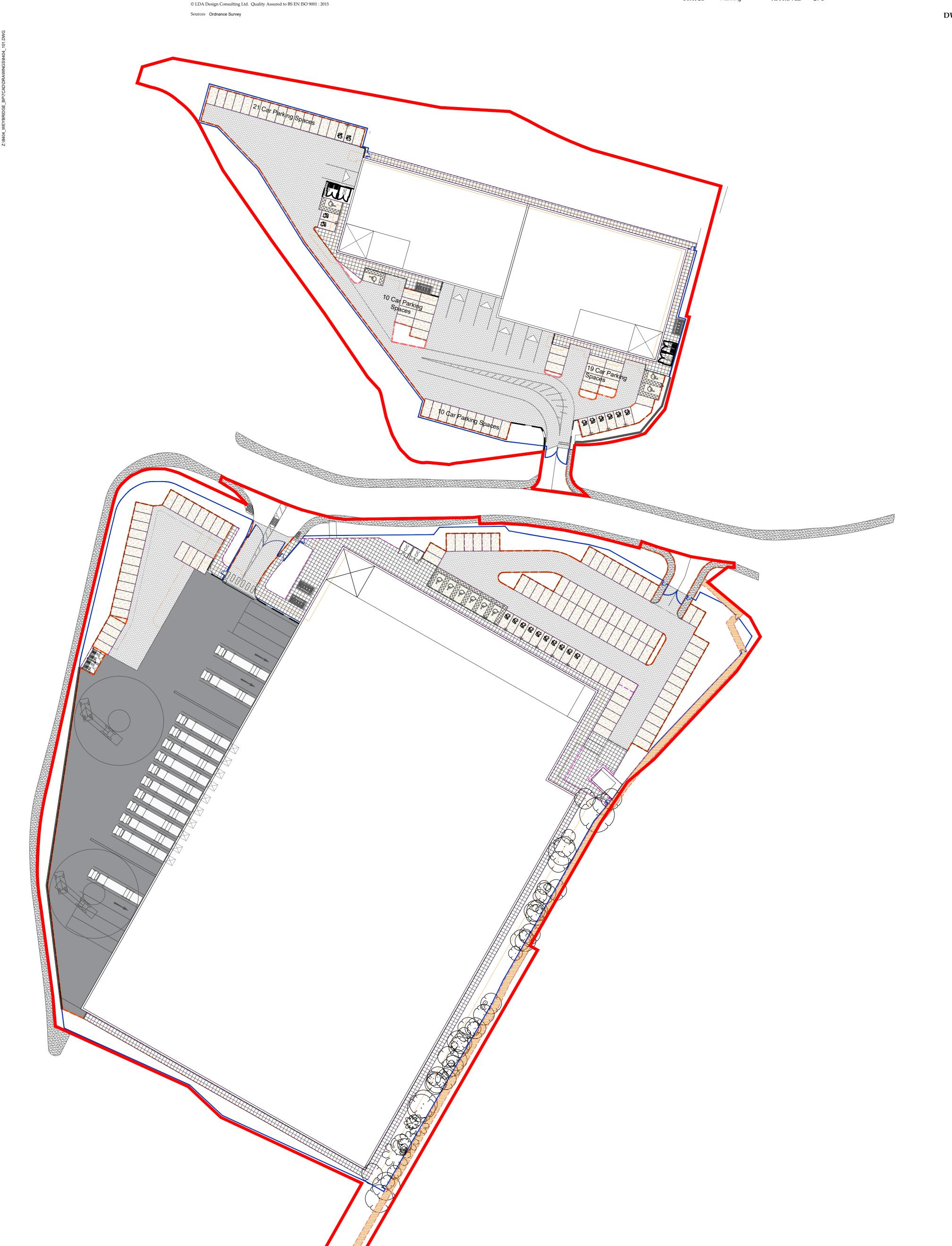
> T: 01733 310 471 DRAWN CHECKED DPu APPROVED DPu


DPu 28.04.22

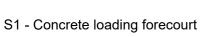
DPu 12.04.22

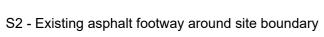
APP. DATE

ISSUED BY Peterborough DATE April 2022 SCALE@A1 1:500 STATUS Planning









S3 - Concrete flag paving around building and to seating area



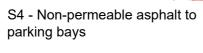
This drawing may contain: Ordnance Survey material by permission of Ordnance Survey on behalf of the Controller of Her Majesty's Stationery Office © Crown Copyright 2019. All rights reserved.

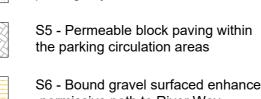
Reference number 0100031673.

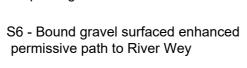
No dimensions are to be scaled from this drawing. All dimensions are to be checked on site.

Area measurements for indicative purposes only.

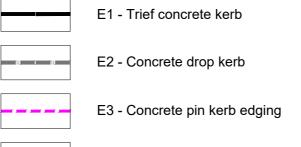
OS Open data / © Natural England / © DEFRA / © DECC / © English Heritage. Aerial Photography - ESRI, DigitalGlobe, GEOEye, i-cubed, USDA FSA,USGD, AEX, Getmapping, Aerogrid, IGN,IGP,swisstopo, the GIS User Community



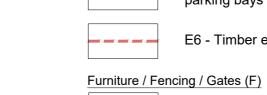


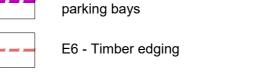


S7 - Concrete blister tactile paving



E4 - Raised concrete kerb (125mm)





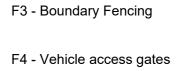
F1 - Picnic table and bench

F2 - Bollard

E5 - Raised concrete kerb (25mm) to



 ∇





F6 - Bike shelter

